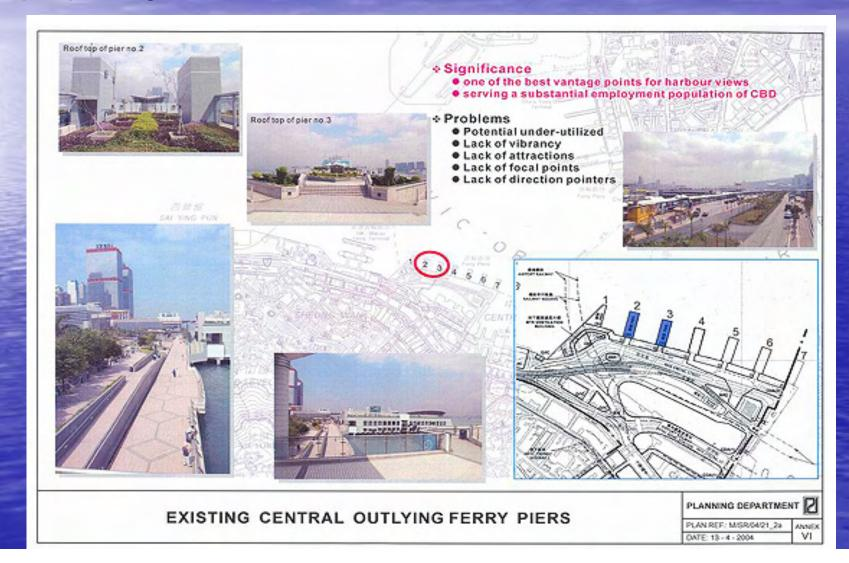
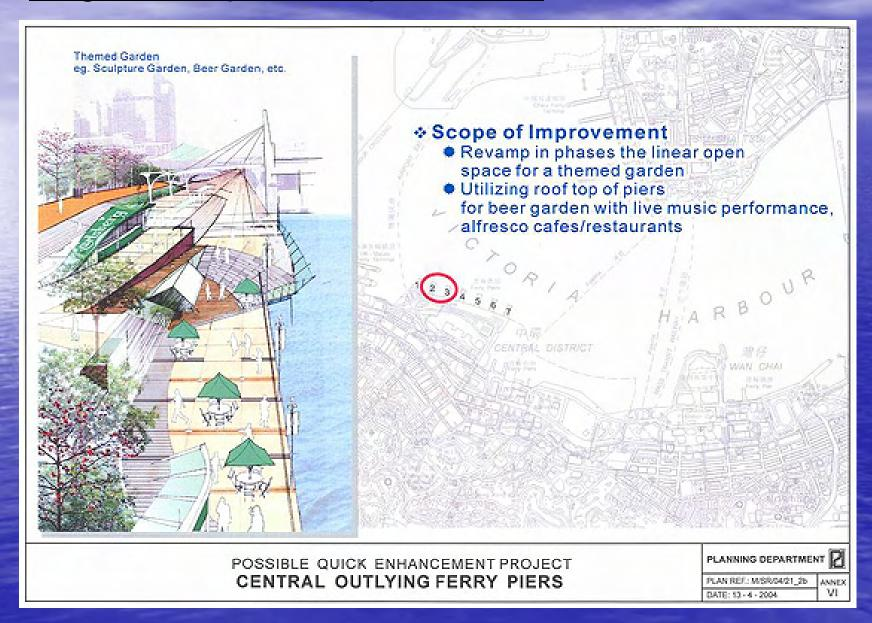


Idea Evolution

 Presentation by Planning Department to HEC on 6 May 2004 proposing to enhance Piers No.2 & 3



Original Scope of Improvement



Idea Evolution (cont.)

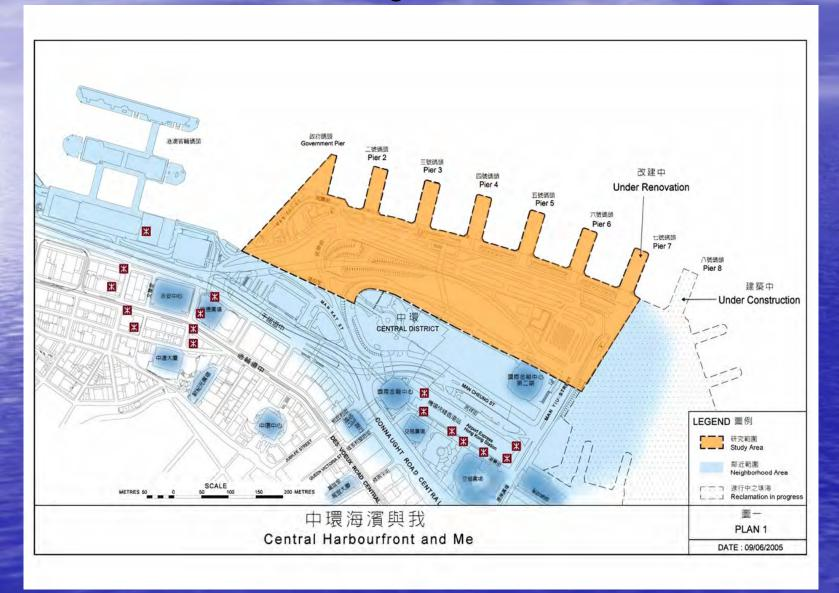
In the 2nd meeting on 8 July 2004, HEC endorsed the idea of using a public engagement programme to get the public involved.

HEC agreed to set up a Task Group to follow.

Study Area



A small scale study



Flow of the Programme

Initial ideas on visions by stakeholders

Public opinion on visions and parameters

Formulation of more concrete parameters

Presentation of suggested visions and parameters

Formulation of parameters by public

Writing up of Design Brief

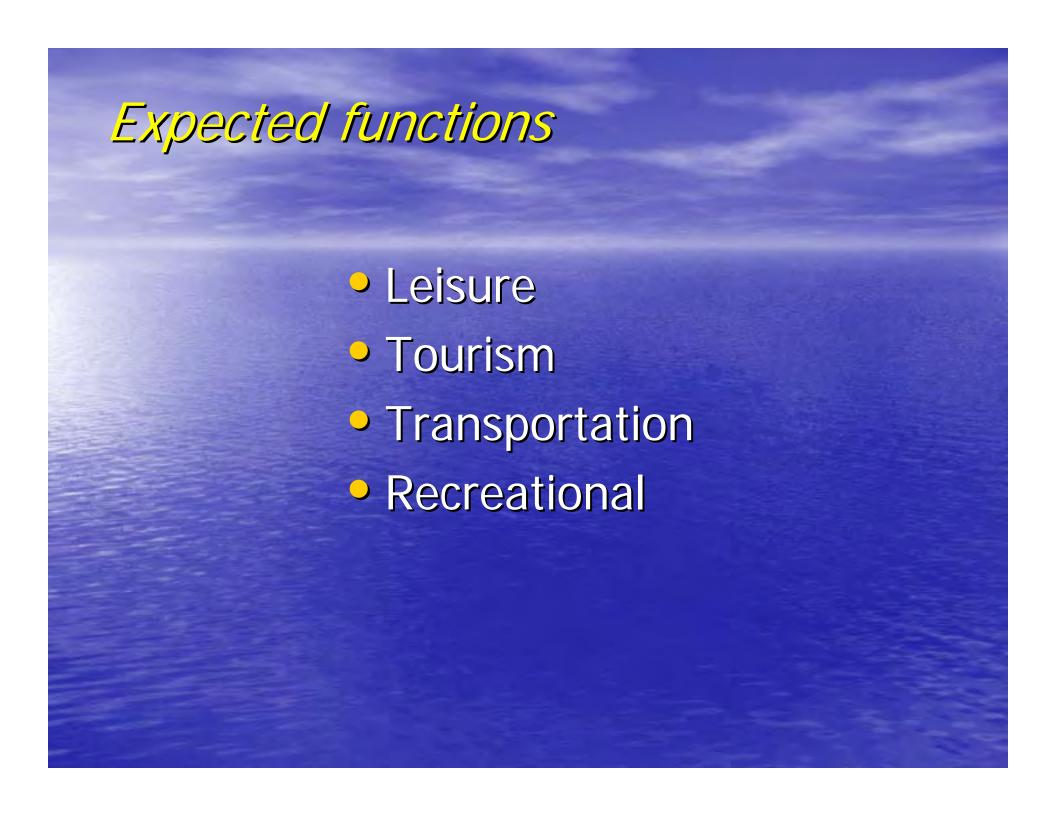
Contents of the Programme

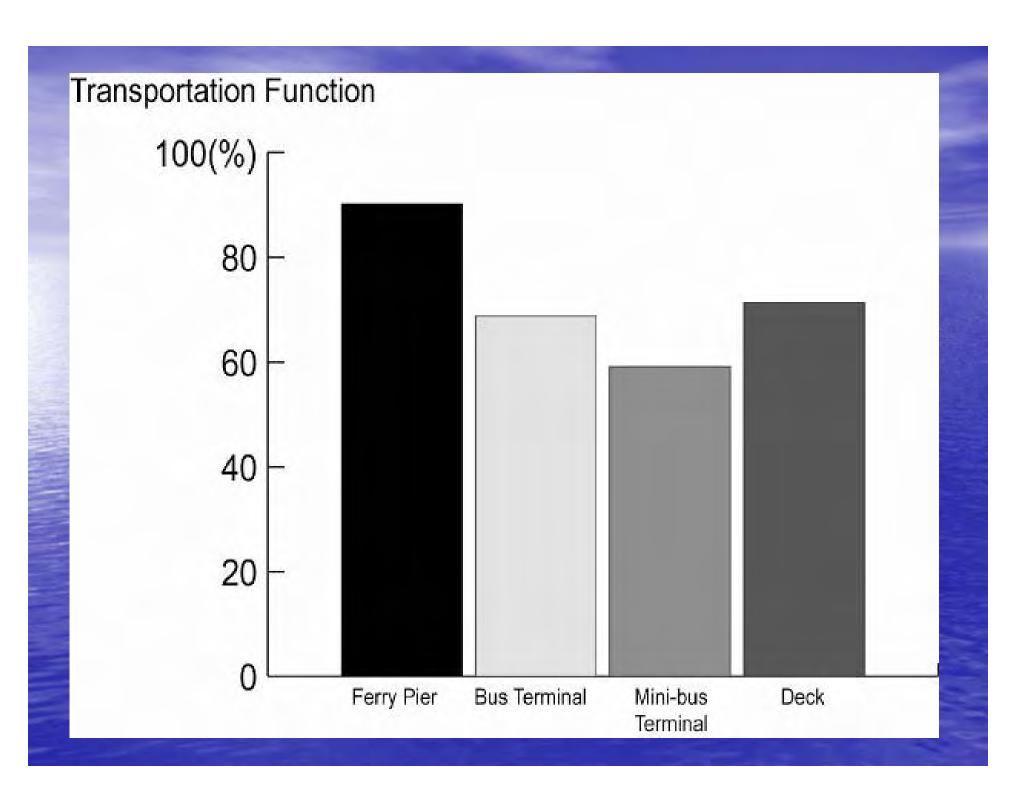
- Brainstorming meetings of stakeholders
- Interviews of major stakeholders
- Public Opinion Survey
- Charette
- Exhibition
- Public Forum
- Formulation of Design Brief

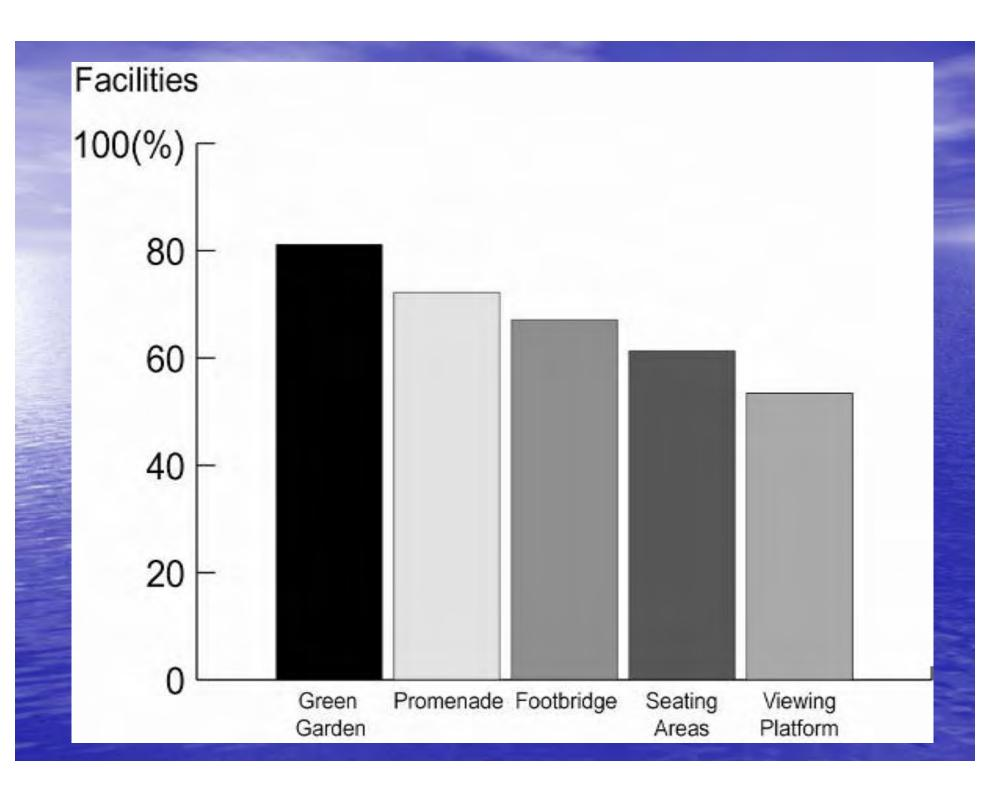


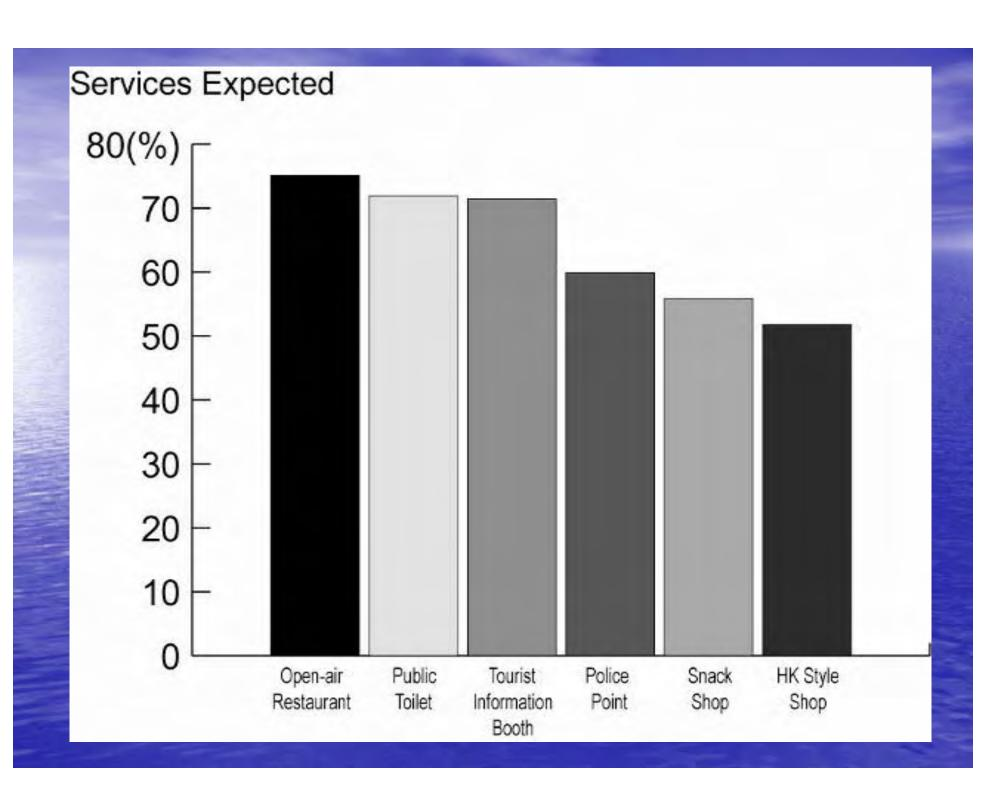
Interviews of major stakeholders & Public Opinion Survey on

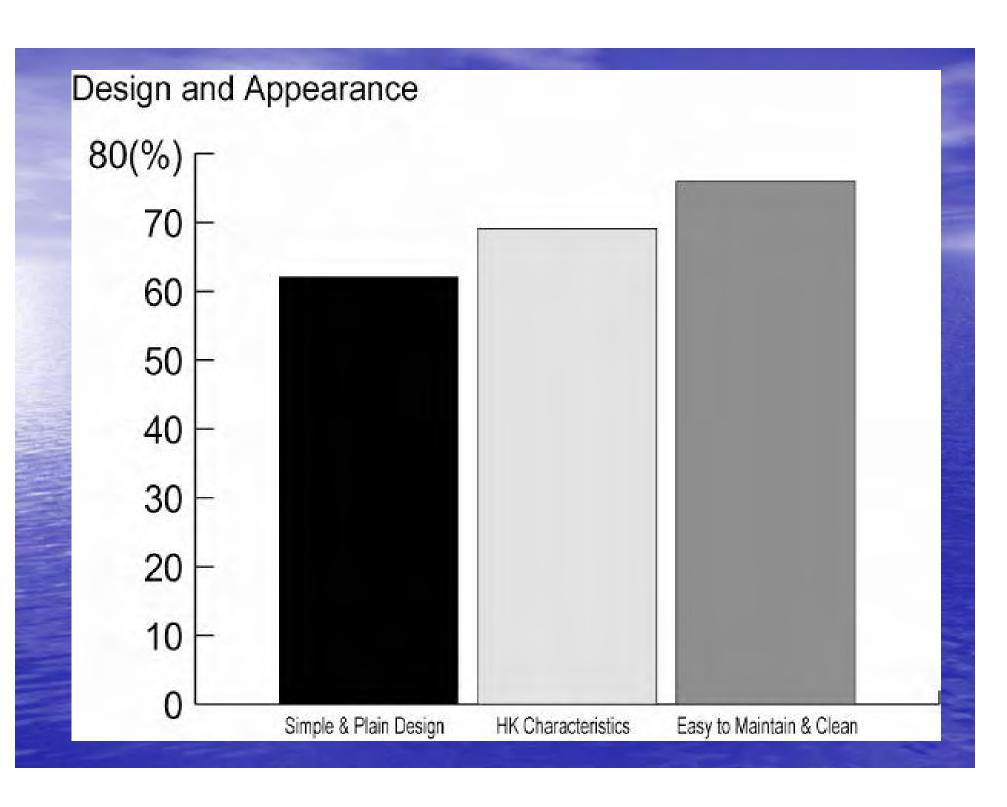
- Expected functions
- Transportation function
- Accessibility
- Facilițies
- Services to be provided
- Decorative elements
- Design features



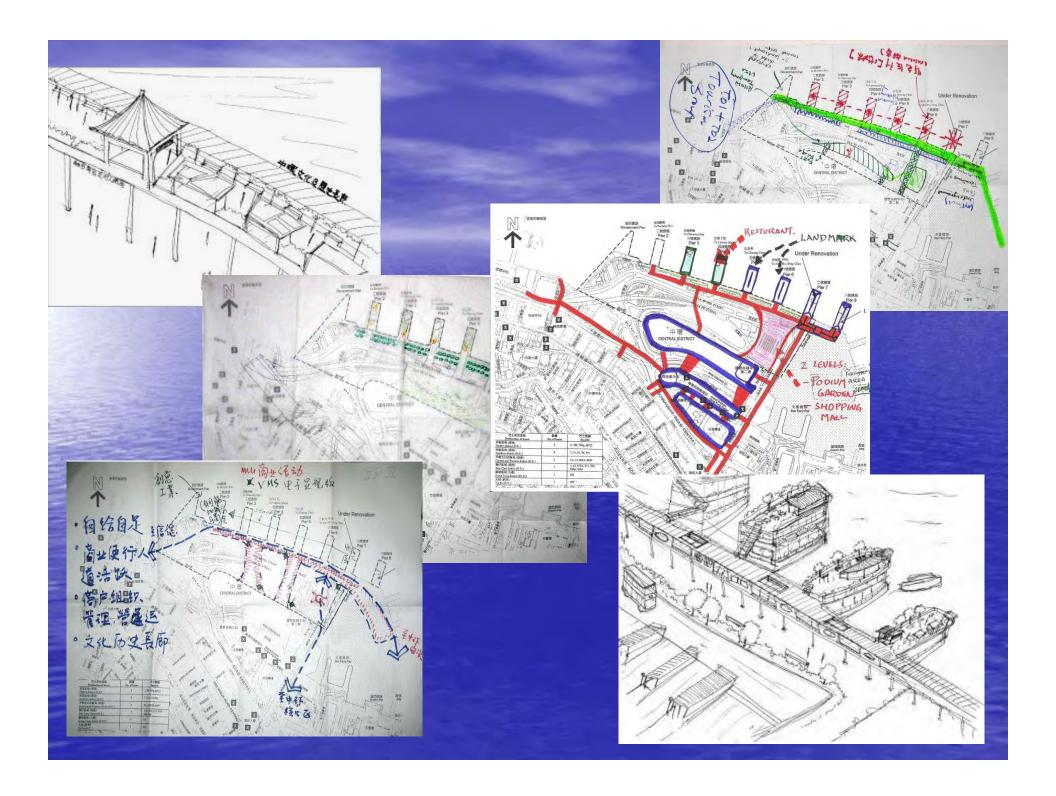














日期 Date: 17/11/05 - 26/11/05 (星期四 Thu) (星期六 Sat)

地點 Venue: 1. 中環五號與六號碼頭間 的有蓋行人通道 Covered Walkway between Central Ferry Piers nos. 5

> 2. 連接交易廣場一座和 環球大廈的行人天橋 Footbridge between One Exchange Square and World Wide House

公眾論壇 Public Forum

日期 Date: 時間 Time:

26/11/05 (星期六 Sat)

下午 2:15pm - 4:30pm

中環三號碼頭(往愉景灣)

地點 Venue: 天台花園

Roof Garden above Central Ferry Piers no.3

(to Discovery Bay)

城大專業顧問有限公司

Enquiry: CityU Professional Services Limited 電話 Tel: 2194-2890 電郵 Email: kalamc@cityu.edu.hk

中環海濱與我計劃由共建維港委員會 辦. 目的是令中環碼頭及其鄰近地帶更富吸引 力和朝氣。歡迎大家出席我們的展覽和論壇, 發表你的意見, 共建美好的中環海濱!

The "Central Harbourfront and Me", a Harbour-front Enhancement Committee public participatory programme, aims to make Central Ferry Piers and adjoining areas more attractive and vibrant for everyone to enjoy. Come and join our Exhibition and Public Forum to tell us your views!

Central Harbourfront

主辦機構 Organized By: 共建維港委員會 larbour-front Enhancement Committee and Me

www.harbourfront.org.hk
















磁等人流,畅通物流
Conveniently direct pedstrian traffic and enhance commodity's flow
連接海陸空交通
Connect water-land-air transport
四通八建
Connect all-rounded locations
交通方便
Improve access
連接附近地區
Link adjacent areas
於賞海景



Enjoy sea-view

欣賞海景 Enjoy sea-view



展示交通工具資料 Display transportation information





單軌列車建接碼頭及中環市中心 Monorail connecting the harbourfront with Central



行人天橋連接IFC II 及碼頭 Foorbridge linking IFC 2 with the Piers



機關現有海濱長廊 Widen existing promenade and walkways




增設電梯及升降機 Provide escalators and lifts



Design Brief

- THE STUDY AREA, EXISTING FACILITIES AND PROBLEMS
- DEVELOPMENT OPPORTUNITIES AND CONSTRAINTS
- PLANNING PARAMETERS AND PRIORITY
 OF FACILITIES
 - Priority of Proposed Land Uses and Facilities
 - Development Control Framework
 - Planning and Urban Design Considerations





Some examples of vibrant waterfronts




Clark Quay, Singapore



Kaohsiung Waterfront







Waterfront for cultural activities



Our Victoria Harbourfront — can be a CHarMing Place too!!



